

MAKING A DIFFERENCE

Strategic electromagnetic geophysical prospecting across a belt- an example over the Albany Fraser Orogeny

Andrew Fitzpatrick

Chief Geophysicist

AEGC2019

4th September 2019

Cautionary Statements & Disclaimers

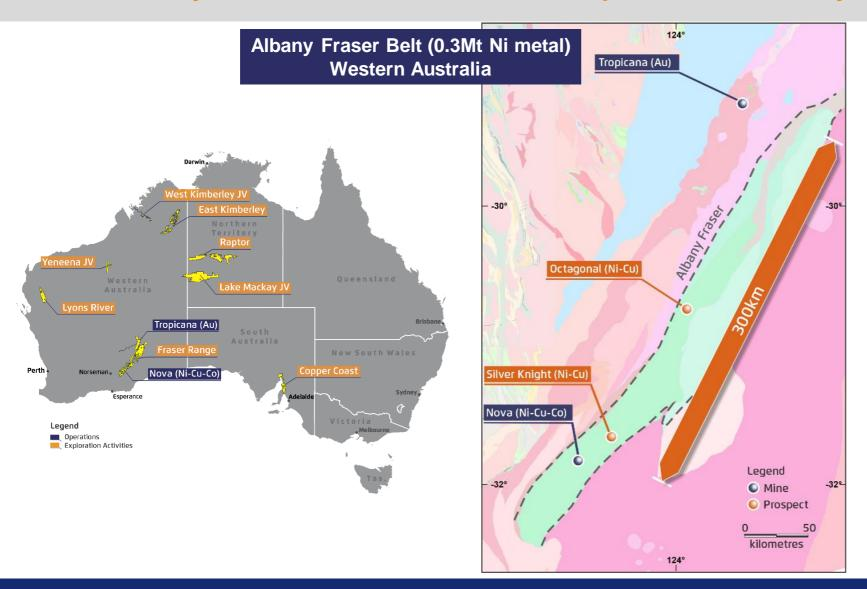


- This presentation has been prepared by Independence Group NL ("IGO") (ABN 46 092 786 304). It should not be considered as an offer or invitation to subscribe for or purchase any securities in IGO or as an inducement to make an offer or invitation with respect to those securities in any jurisdiction.
- This presentation contains general summary information about IGO. The information, opinions or conclusions expressed in the course of this presentation should be read in conjunction with IGO's other periodic and continuous disclosure announcements lodged with the ASX, which are available on the IGO website. No representation or warranty, express or implied, is made in relation to the fairness, accuracy or completeness of the information, opinions and conclusions expressed in this presentation.
- This presentation includes forward looking information regarding future events, conditions, circumstances and the future financial performance of IGO. Often, but not always, forward looking statements can be identified by the use of forward looking words such as "may", "will", "expect", "intend", "plan", "estimate", "anticipate", "continue" and "guidance", or other similar words and may include statements regarding plans, strategies and objectives of management, anticipated production or construction commencement dates and expected costs or production outputs. Such forecasts, projections and information are not a guarantee of future performance and involve unknown risks and uncertainties, many of which are beyond IGO's control, which may cause actual results and developments to differ materially from those expressed or implied. Further details of these risks are set out below. All references to future production and production guidance made in relation to IGO are subject to the completion of all necessary feasibility studies, permit applications and approvals, construction, financing arrangements and access to the necessary infrastructure. Where such a reference is made, it should be read subject to this paragraph and in conjunction with further information about the Mineral Resources and Ore Reserves, as well as any Competent Persons' Statements included in periodic and continuous disclosure announcements lodged with the ASX. Forward looking statements in this presentation only apply at the date of issue. Subject to any continuing obligations under applicable law or any relevant stock exchange listing rules, in providing this information IGO does not undertake any obligation to publicly update or revise any of the forward looking statements or to advise of any change in events, conditions or circumstances on which any such statement is based.
- There are a number of risks specific to IGO and of a general nature which may affect the future operating and financial performance of IGO and the value of an investment in IGO including and not limited to economic conditions, stock market fluctuations, commodity demand and price movements, access to infrastructure, timing of environmental approvals, regulatory risks, operational risks, reliance on key personnel, reserve and resource estimations, native title and title risks, foreign currency fluctuations and mining development, construction and commissioning risk. The production guidance in this presentation is subject to risks specific to IGO and of a general nature which may affect the future operating and financial performance of IGO.

Why Explore in the Albany Fraser Belt?



There are very few other belts with as much upside as the Albany Fraser Belt



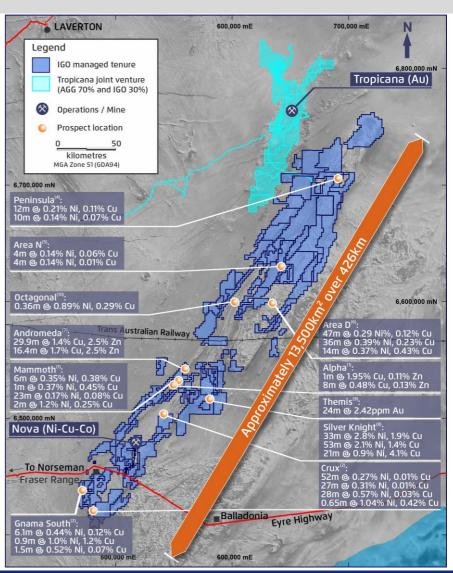


The challenge

Belt wide exploration



- Several mafic/ultramafic intrusions are known to occur along the Albany Fraser Belt
- Multiple companies have reported magmatic Ni-Cu sulphides in mafic and ultramafic rocks along the entire belt
- Sulphide occurrences range from disseminated to blebby to massive
- The presence of multiple mafic/ultramafic intrusions, some with Ni-Cu sulphides is typical for belts that host multiple Ni-Cu deposits
- Recent discoveries highlight the potential for VMS Cu-Zn and Au

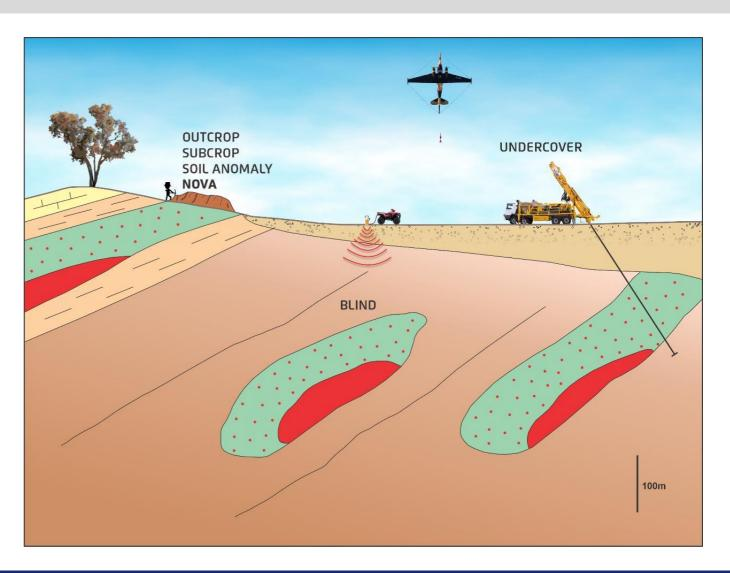


How to explore for Magmatic Sulphide Mineralisation

Exploration methodologies change with the search space



- Different ideas and technologies are required to explore the whole Albany Fraser Belt
- The mineral explorers 'toolbox' changes with the 'search space' (depth to target, cover thickness and cover type)
- We need and have used a range of systematic approaches/technologies and ideas to make the next discovery
- These include:
 - Airborne and ground Electromagnetics
 - Systematic Aircore drilling for geology and geochemistry
 - Gravity data
 - Diamond and RC drilling
 - R&D through tested institutions



AEM- System Selection



Forward model response of basement conductor underlying conductive overburden


	Regolith Conductivity 62.5 mS/m				Regolith Conductivity 330 mS/m			
	Target de	depth 40m Target depth 200		pth 200m	Target depth 40m		Target depth 200m	
AEM System	Model 1	Line	Model 2	Line	Model 3	Line	Model 4	Line
SPECTREM	Yes	7000	Yes	7010	Yes	7020	Yes - weak	7030
TEMPEST 25 Hz	Yes	8000	Yes	8010	Yes	8020	Yes - weak	8030
TEMPEST 12.5 Hz (*)	Yes	9000	Yes	9010	Yes	9020	Yes	9030
VTEM Super Max	Yes	1000	No	1010	Yes – weak	1020	No	1030
XCite	No	2000	No	2010	No	2020	No	2030
SkyTEM ⁵¹⁶ 25 Hz High Mom	Yes	5000	No	5010	Yes – weak	5020	No	5030
SkyTEM ⁵¹⁶ 12.5 Hz High Mom	Yes	6000	No	6010	Yes	6020	No	6030
HeliTEM 25 Hz	Yes	3000	No	3010	Yes – weak	3020	No	3030
HeliTEM 12.5 Hz (*)	Yes	4000	Yes (X)	4010	Yes	4020	Yes (X)	4030

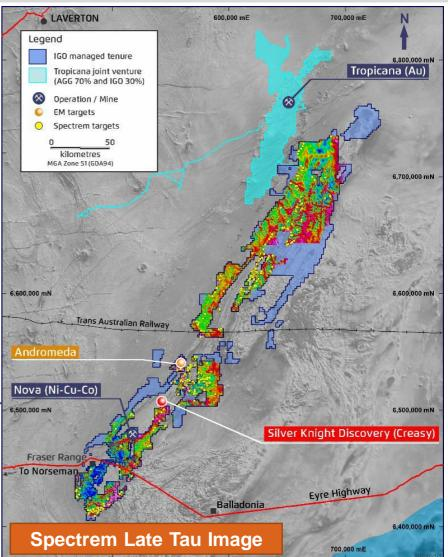
*Noise levels assumed Completed by Mira Geoscience

Regional Exploration

Electromagnetic Surveying

- SpectremAir completed the ~46,000 line km survey of airborne EM in the Fraser Range
- Numerous targets generated that need to be followed up using ground MLEM systems
- Spectrem has demonstrated that it can detect EM conductors associated with massive sulphides to >300m where transported cover is thin and basement is resistive
- No basement conductors have been detected beneath paleo-channels > 50m thick






Survey Products

Multiple datasets- one platform

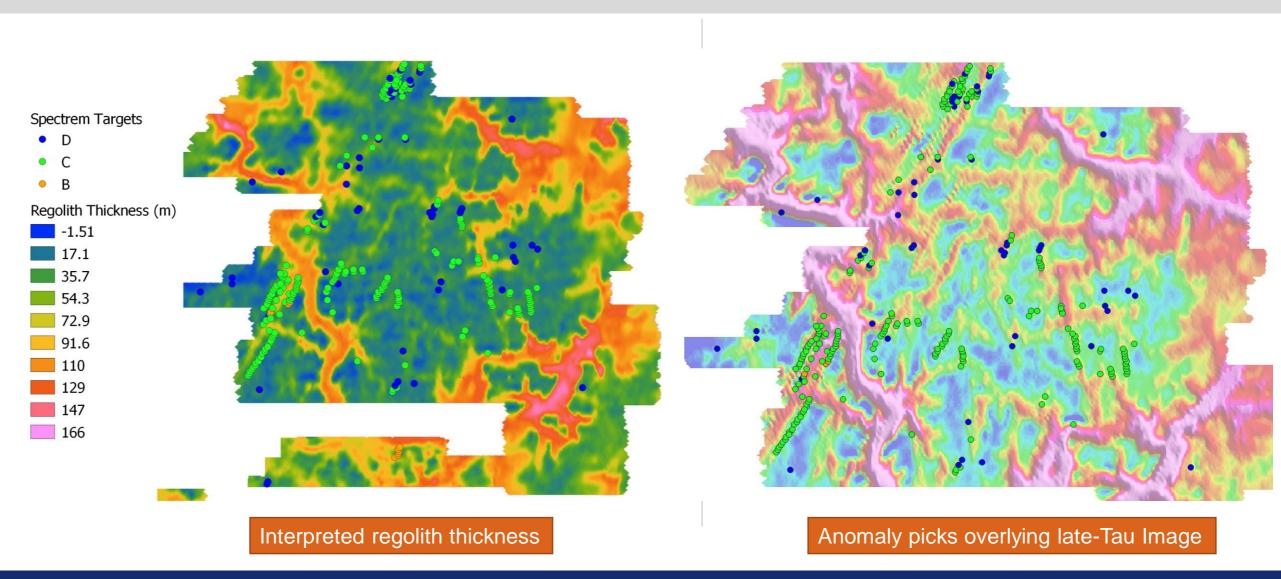




Interpretation Products

Regolith thickness and anomaly picks

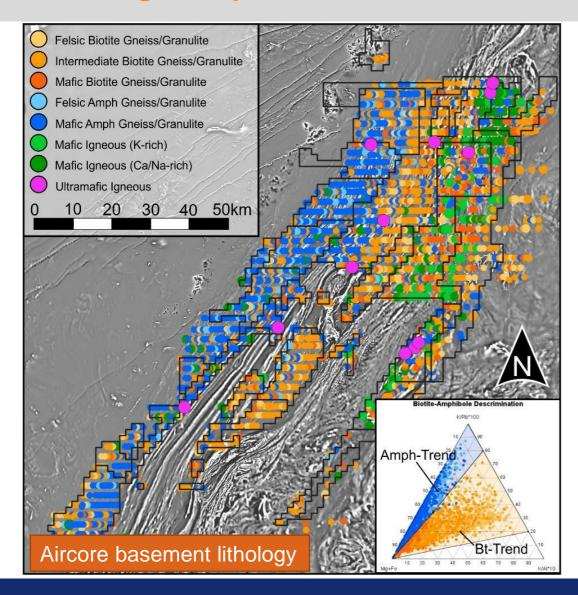


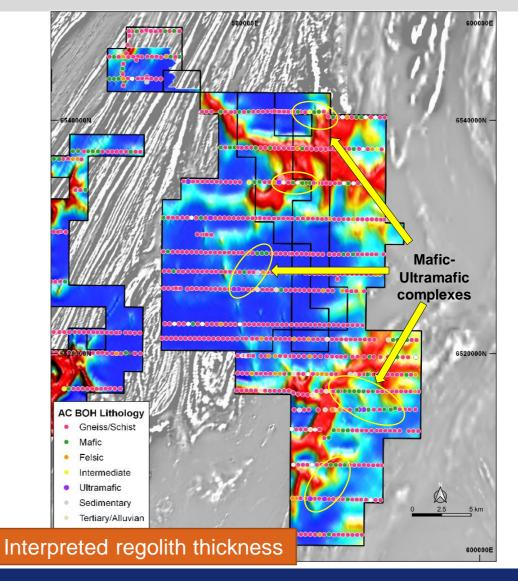


Integrated interpretation

Aircore drilling and Spectrem







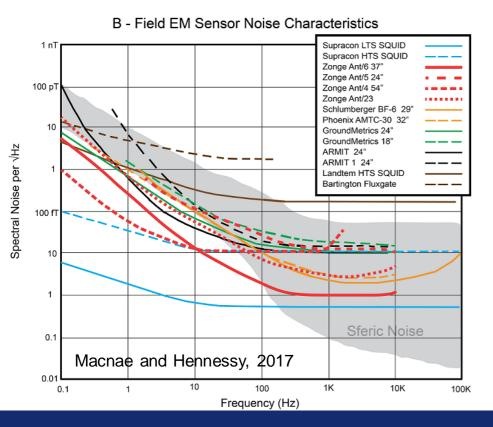
Regional Exploration


Ground MLEM surveys

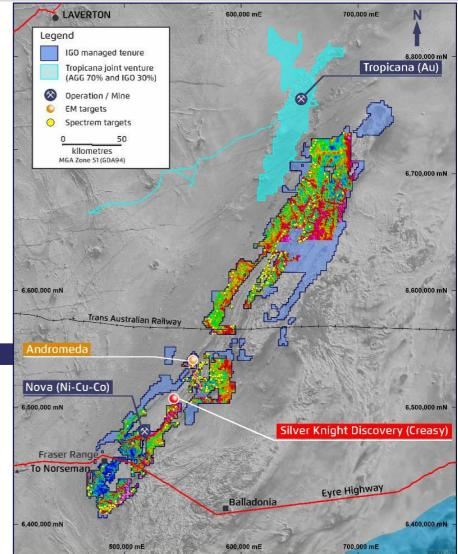


One LT SQUID and three HT SQUID sensors are following-up the Spectrem targets to test for drill-worthy EM conductors in Slingram MLEM configuration (400 x 400 and 200 x 200m)

 The SQUIDs can detect conductors to >600m beneath thick cover and >1200m in resistive areas







Ground EM Target size, depth and detection

Forward models to assist geologists

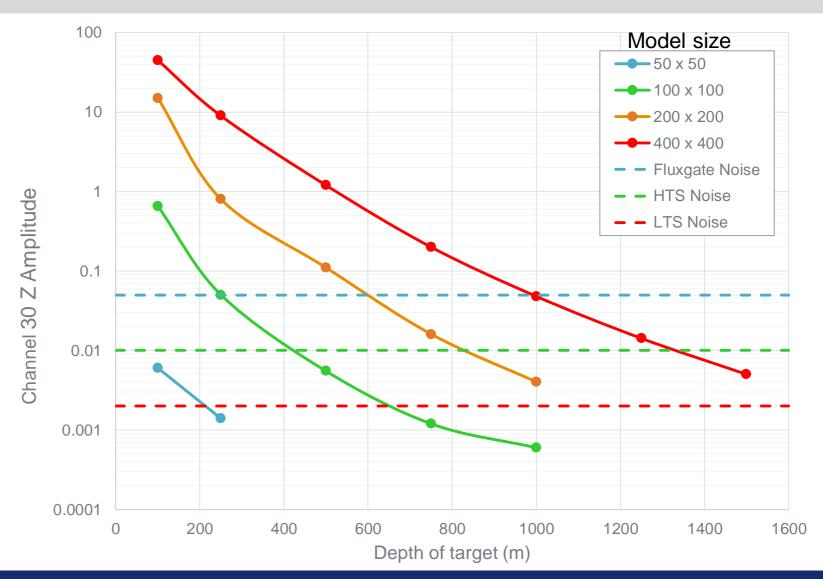


Survey configuration

- 400 x 400m Slingram
- 0.167 Hz

Target plate

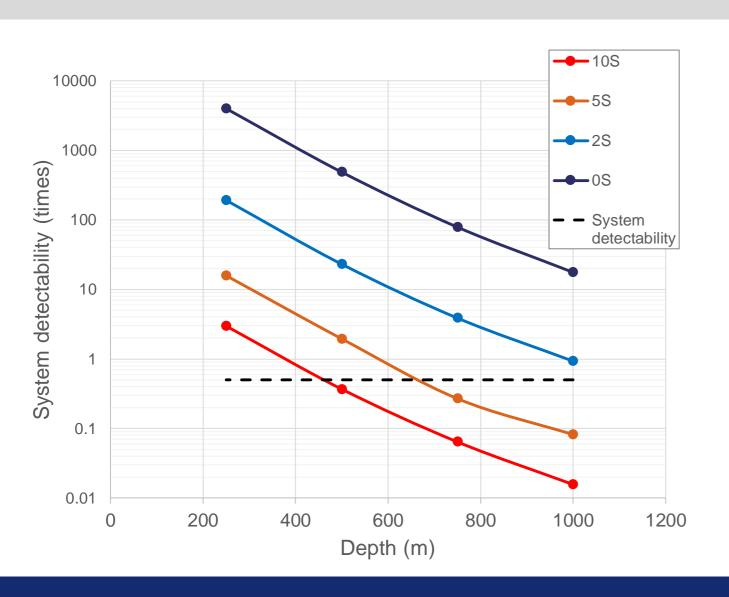
- 2000S
- Flat lying

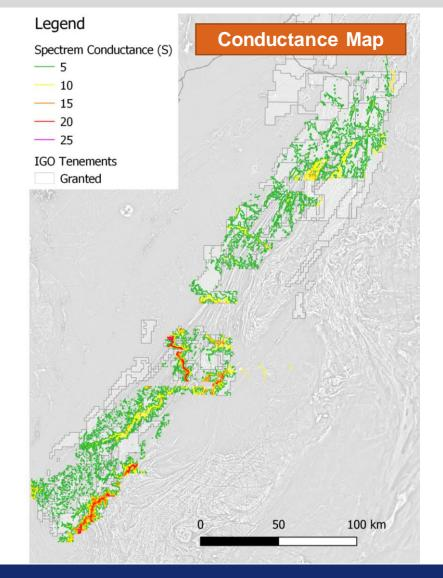


Conductance of Regolith

400 x 400m Plate 0.167 Hz Tx, 2000S horizontal plate model



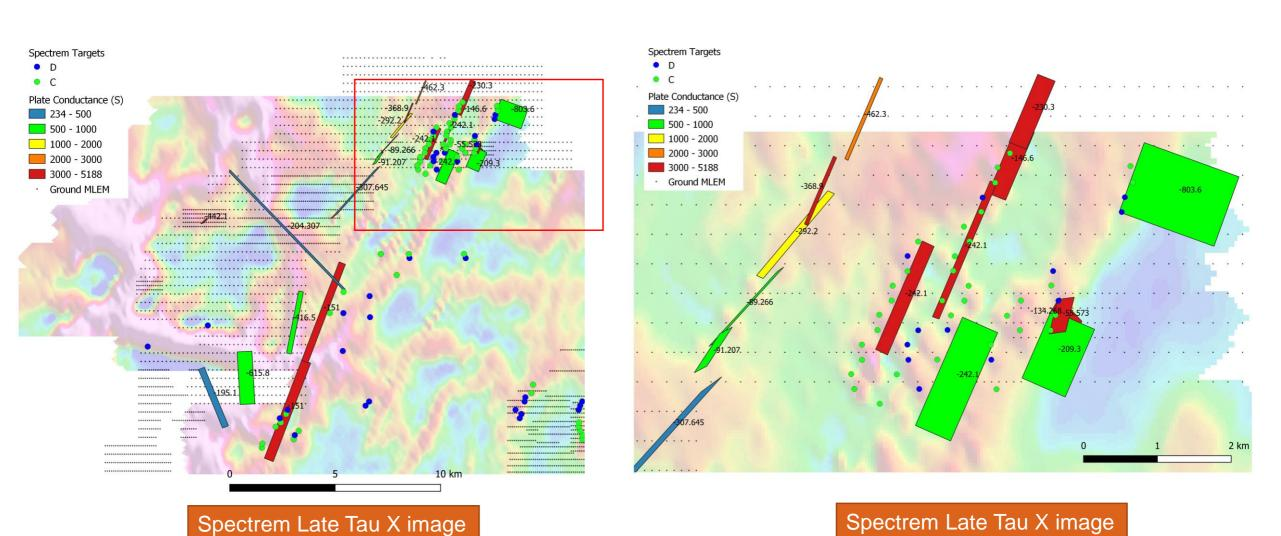




Reconciling AEM with Ground EM

Follow-up ground EM confirms geometry and conductance of targets

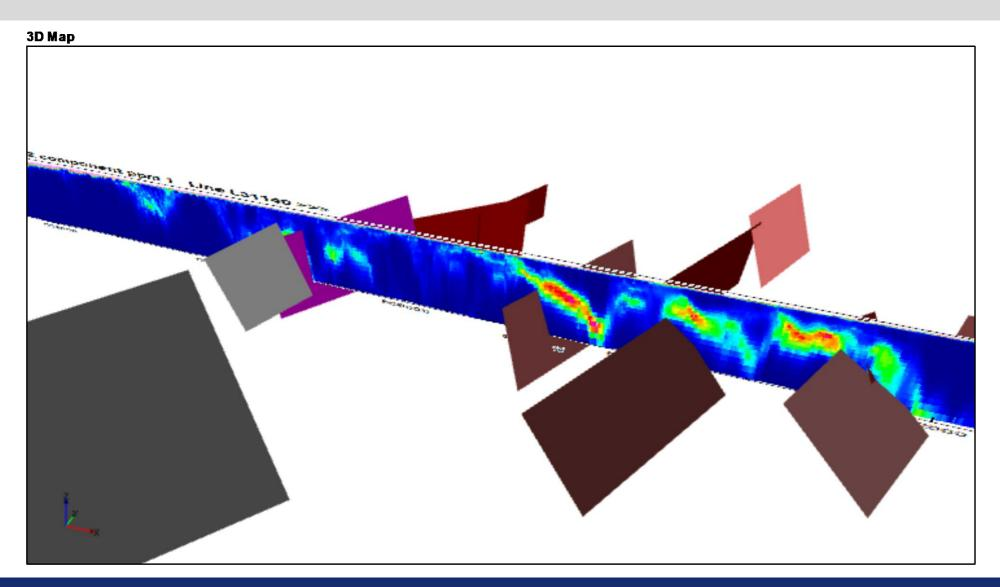




Wooley Section

3D View of GALEI section and Ground EM plates





Fraser Range

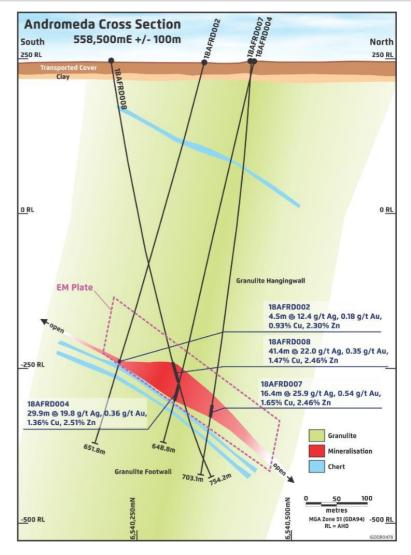
Andromeda Discovery

igo

- Four diamond drill holes completed with DHEM
- DHEM indicates massive sulphide conductor is open in three directions and may extend 100m (the limit of DHEM) in any direction
- Assay results include:



Hole ID	From (m)	To (m)	Width (m)	Cu %	Zn %	Au ppm	Ag ppm
18AFRD002 ¹	510.50	515.00	4.5	0.93	2.30	0.18	12.4
18AFRD004 ¹	548.10	578.00	29.90	1.36	2.51	0.36	19.8
18AFRD007 upper ¹	539.06	542.69	3.63	2.06	2.25	0.67	32.2
18AFRD007 main¹	547.61	564.00	16.39	1.65	2.46	0.54	25.9
18AFRD008 #1 ¹							
	435.02	438.54	3.52	2.51	2.32	0.38	31.6
18AFRD008 #2 ¹	499.57	504.24	4.67	0.63	1.92	0.38	12.1
18AFRD008 #3 ¹	531.18	572.54	41.36	1.47	2.46	0.35	22.0
18AFRD008 #4 ¹	576.70	584.55	7.85	0.77	2.11	0.68	13.3

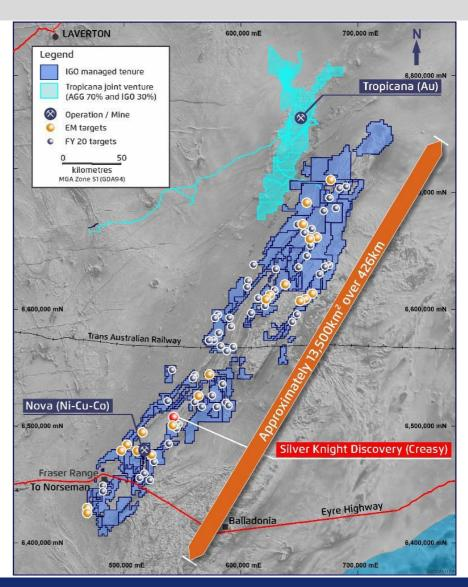


Conclusions

igo

Strategic electromagnetic geophysical prospecting across a belt

- Use of geophysical technologies is a key component of exploration
- Successful application of regional airborne EM and aircore geochemical programme for identifying prospective areas and targets
- Ground EM utilising SQUID's is providing drill-ready targets to maximum depth of penetration
- Future developments include upgrading EM systems to increase their effectiveness and efficiencies





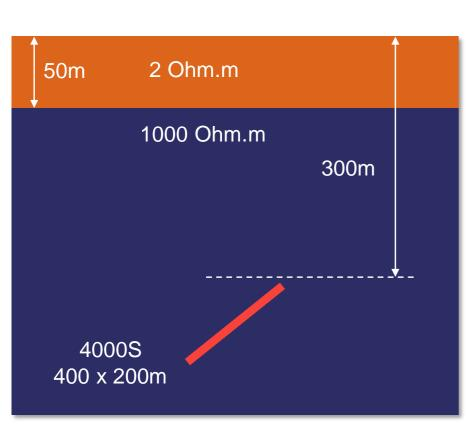


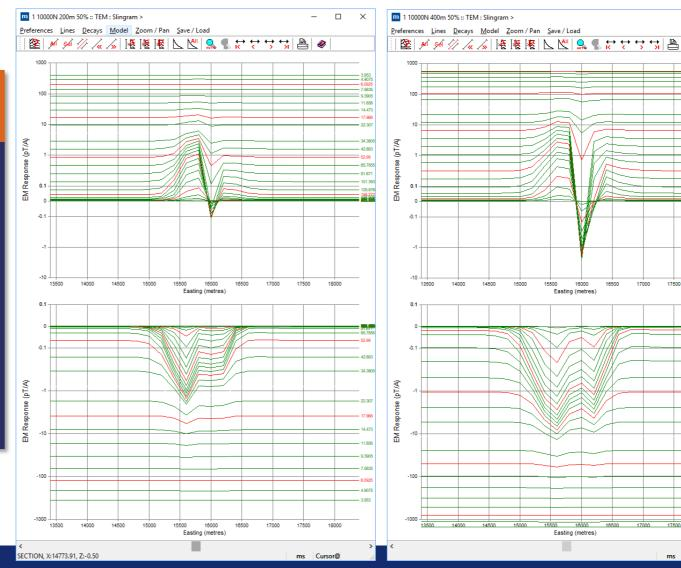
igo.com.au

New transmitter development

Rationale-Increase moment to 400 x 400m x 100 Amp for 200m loop







New transmitter development

Rationale-Increase moment to 400 x 400m x 100 Amp for 200m loop



